ADIRONDACKS WATERWAARS



Scan this QR code with your smartphone to take our aerial tour!





Buy map. Throw dart.

The 2012 Outback. The adventurer's vehicle of choice. Symmetrical All-Wheel Drive grips whatever comes your way. An efficient transmission gives you an enviable 29 mpg. Best of all, it's built in a zero landfill plant, so you can indulge your urge to explore, responsibly. Love, It's what makes a Subaru, a Subaru.



Outback, Well-equipped at \$24,380

Where a signal in two property of a P Corporation of the second strategies of the property of the second strategies of



For a week...or a lifetime... you'll find it here.

Adirondack "By Owner"

Real Estate for Sale • Vacation Rentals • Timeshares

1,000+ photo listings of properties in every price range and style located throughout the Adirondack region.

www.AdkByOwner.com



Paddle the Waters of a Wilderness Like No Other

outfitters will be happy to make your outing memorable.

Adirondack Region Information Centers



Adirondack Regional Tourism Council

Comprehensive travel information for a seven-county region. www.VisitAdirondacks.com

Franklin County Tourism

518-483-9470 or 800-709-4895 www.adirondacklakes.com

Hamilton County Tourism

518-548-3076 or 800-648-5239 www.adirondackexperience.com info@adirondackexperience.com

Regional Office of Sustainable Tourism/Lake Placid CVB 518-523-2445 or 800-447-5224 www.lakeplacid.com info@lakeplacid.com

Lewis County Tourism 800-724-0242 www.

adirondackstughill.com info@adirondackstughill.com

Adirondack Coast Visitors Bureau

(Clinton County) 518-563-1000 or 877-242-6752 www.goadirondack.com

St. Lawrence County Chamber of Commerce

315-386-4000 or 877-228-7810 www.northcountryguide.com

Warren County Tourism

518-761-6366 or 800-365-1050 ext. 908 www. visitlakegeorge.com

Flow Paul Jamieson and Donald Morris **Adirondack Passage:** The Cruise of the Canoe

William Howard Bob Marshal in the Adirondacks Writings of a Pioneering Wilderness Preservationist. Edited by Phil Brown

Canoe and Kayak Guide: East-Central New York State Edited by Kathie Armstrong and Chet Harvey.

Sairy Gamp Christine Jerome

Adirondack Canoe Routes?

Russell Dunn

Adirondack Waterfall Guide

GUIDEBOOKS

Adirondack Canoe Waters: North

Canoe Guide to Western and Central New York State Edited by Mark Freeman.

Canoeing the Adirondacks with Nessmuk

The Adirondack Letters of George Washington Sears. George Washington Sears. Dan Brenan, editor.

Northern Adirondacks, South Central Adirondacks, West Central Adirondacks, Adirondacks, Southeastern Adirondacks, Northwestern Adirondacks, Northeastern Adirondacks. Barbara McMartin

An Introduction to Adirondack Canoeing. Barbara McMartin

Longstreet Highroad Guide to the New York Adirondacks

Ouiet Water Canoe, New York John Hayes and Alex Wilson

of the Adirondacks and Canada

the Saranac Lakes/Saint Regis Canoe stores. www.adirondackmaps.com

Universally Accessible Waterways in the Adirondacks

Adirondack Map Series Series of five topographic trail maps: Central Mountains, High Peaks Region, Lake George Region, Northwest Lakes, West-Central Wilderness Area. Scale: 1:62,500. Find at area sporting goods stores. www.adirondackmaps.com

Adirondack Paddler's Map for Canoe & Kavak Travel

Large waterproof topographic map. Includes the Saranac Lakes Chain and headwater ponds, St. Regis Lakes and St. Regis Canoe Area, Osgood River and Rainbow Lake area, Santa Clara Tract (St. Regis River and Madawaska Area), Five Ponds Wilderness and Oswegatchie River, William C. Whitney Wilderness (Little Tupper Lake, Round Lake and Lake Lila), Cranberry Lake Wild Forest, Raquette River (Long Lake to below Tupper Lake), Bog River Flow and Lows Lake. Designated wilderness/ wild forest areas, access and boat launch sites, parking, portage trails, campsites, lean-tos and hiking trails. Scale:1:50,000. www.canoeoutfitters.com

National Geographic Trails **Illustrated Map Series:** Adirondack Park Series of five topographic maps. Trails

are marked with point to point mileage. Designated wilderness and wild forest areas, access and boat launch sites, parking, leantos and portage trails. Waterproof. Scale: 1:75,000. Map 742: Lake Placid/High Peaks Map 743: Lake George/Great Sacandaga Map 744: Northville/Raquette Lake Map 745: Old Forge/Oswegatchie Map 746: Saranac/Paul Smiths

NY State Atlas and Gazetteer

DeLorme Mapping www.delorme. com

U.S.G.S. Topographic Maps

Available at area sporting goods stores.

Northern Forest Canoe Trail Map

Adirondack North Country (west): Fulton Chain of Lakes to Long Lake. Adirondack North Country (central): Long Lake to Saranac River. Adirondack North Country (east): Saranac River to Lake Champlain.

NFCT Safety Brochures:

The Paddler's Safety Checklist Wear It! Life Jackets Matter Cold Water Survival

Recreational opportunities for people with mobility impairments can be found throughout the Adirondacks. Look for universally accessible facilities such as docks, outhouses and viewing platforms at places such as Ausable Marsh (pg. 9), Lampson Falls (pg. 11), Sand Pond-Mud Pond Area on the West Branch Oswegatchie River (pg. 14), Francis Lake (pg. 14) and Moss Lake (pg. 14). Scenic boat tours can be enjoyed on many Adirondack lakes. John Dillon Park, just north of Long Lake, is a state-of-the-art facility (www. dillonpark.org) that does it all. Check with full-service outfitters for more options.

Cover photo: ©Teresa Farrell, JMF Publishing Inc.

To advertise in the 2013 edition please contact JMF Publishing, Inc ads@jmfpublishing.com

Published and distributed by Adirondack Regional Tourism Council PO Box 911, Lake Placid NY 12946 • www.VisitAdirondacks.com

Disclaimer: By its compilation and distribution of this brochure, the Adirondack Regional Tourism Council assumes no responsibility of any nature for damages or injury to persons or property arising out of or resulting from travel on any of the routes described herein, or from any service, sales or accommodations provided by the businesses represented herein, and accordingly, does tions provided by the busilesses represented technical accordingly, ac

hunting regulations and licenses, contact the DEC offices listed below. Normal office hours are Monday-Friday, 8:30am to 4:45pm.

For trail conditions, backcountry information and permits, fishing and

NYS Dept of Environmental Conservation (DEC)

DEC HEADQUARTERS

625 Broadway, Albany, NY 518-402-8013 www.dec.state.ny.us

DEC Region 5

Clinton, Franklin, Essex, Hamilton, Warren, Fulton, Saratoga & Washington Counties

DEC Region 5 Headquarters: Ray Brook, 518-897-1200 **DEC Region 5 Sub-Offices:** Northville, 518-863-4545 Warrensburg, 518-623-1200

St. Lawrence, Lewis, Herkimer, Jefferson & Oneida Counties DEC Region 6 Headquarters: Watertown, 315-785-2239 **DEC Region 6 Sub-Offices:** Potsdam, 315-265-3090 Herkimer, 315-866-6330 Lowville, 315-376-3521

DEC Region 6

Forest Preserve Campgrounds Reservations 800-456-CAMP www.reserveamerica.com

Park-wide DEC Forest Ranger Emergency Search and Rescue and Forest Fire Hotline: 518-891-0235

Discover the Adirondacks Series

There are more than 3,000 lakes and ponds and 6,000 miles of rivers and streams in the Adirondacks. Paddling ranges from roiling white-

This is a general guide to locations for paddling opportunities. Once you decide on a location, get yourself a good topographic

ADIRONDACK GUIDEBOOKS AND MAPS

Environmental Conservation publications or call them for specific information (see left). Much of the lands that border the routes

identified in this guide are privately owned. State navigation law allows for paddlers to travel on private lands for short distances

to bypass obstacles in the waterway. However, entering private lands for any other reason, including putting in and taking out,

is trespassing, unless permission has been granted from the landowner. If you lack experience or gear, knowledgeable guides and

water chutes to glassy ponds where deer stop to drink; from a short circuit around a scenic lake to a multi-day river and lake trip.

map and/or guidebook. Special usage regulations may apply along some routes, so refer to the appropriate Department of

Adirondack High Peaks, Southern Southwestern Adirondacks, Eastern Adirondacks, Central Adirondacks,

Fun on Flatwater

Phil Brown

MAPS Adirondack Canoe Map

Old Forge to Upper Saranac Lake and Area. Available at local sporting goods

Reflections from Canoe Country: Paddling the Waters Christopher Angus

YOU STAY DRY AND COMFORTABLE OUTSIDE

WITH GORE-TEX® INSIDE.

HIKING BOOTS ENGINEERED WITH GORE-TEX* PRODUCT TECHNOLOGY.

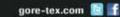
The great outdoors before you, miles of rough terrain behind you, cold water beneath you. Time to breathe deeply and relax, just like your feet. Boots engineered with GORE-TEX* product technology combine breathable climate comfort and durable waterproof protection for your outdoor activities.

Experience more

GUARANTEED TO KEEP YOU DRY GORE-TE)

Highly Breathable

Durably Waterproof



Adirondack Waterways Map Index

How to use the Descriptions & Maps

GET MORE INFORMATION

The descriptions are brief and the maps rudimentary—the information provided here is not intended to be used as a working field guide. The complex nature of the waterways found in the Adirondacks requires that you obtain a good map and guidebook before setting out. The guidebooks and maps will not only help make your outing a safer one, they will also enhance your experience by providing interesting background information on the areas you will be visiting. A list of guidebooks and maps is found

on page 19. Area and regional information centers and the NYS Department of Environmental Conservation (DEC) are also good sources of more

information (see page 3).

WHITEWATER

Whitewater trips require special skills and equipment. See International Scale of River Difficulty below. It is essential to obtain good maps and guidebooks before venturing out to do any whitewater trips. If you don't have the necessary skills or equipment, consider taking a guided trip with outfitters who provide these services.

WATER LEVELS

Adequate water levels are essential to running most of the river and whitewater routes in this brochure. Extreme water levels will change the difficulty classification of rivers (see below). Minimum and ideal levels are suggested in guidebooks. Most river routes are best done in the Spring (April to May), Fall or after periods of heavy rain.

Personal Floatation Devices: New York State Law requires all boats and canoes must carry a U.S. Coast Guard approved wearable Personal Floatation Device (PFD) for each person in the boat. State law also requires that children must be wearing a PFD, and highly recommend that all occupants wear a PFD.

INTERNATIONAL SCALE OF RIVER DIFFICULTY

Class I. Moving water with a few riffles and small waves. Few or no obstructions.

Class II. Easy rapids with waves up to three feet and wide, clear channels that are obvious without scouting. Some maneuvering is required.

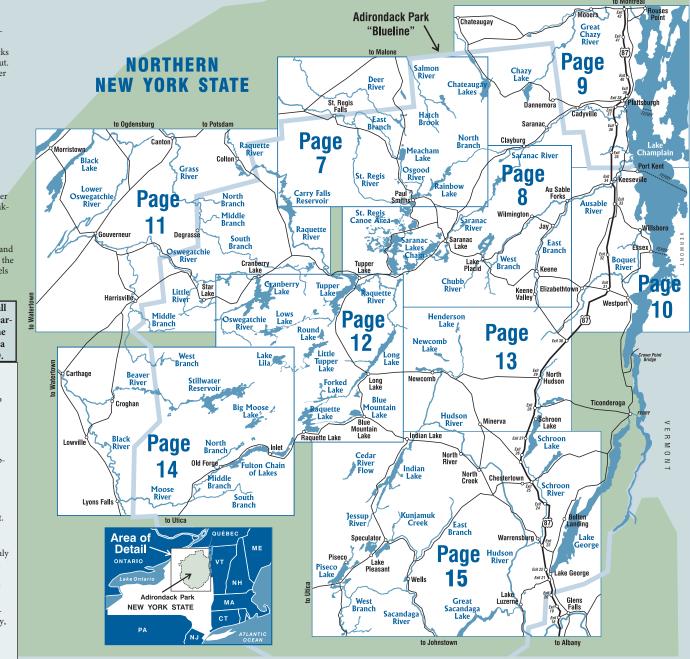
Class III. Rapids with high, irregular waves often capable of swamping an open canoe. Narrow passages that often require complex maneuvering. May require scouting from shore.

Class IV. Long, difficult rapids with constricted passages that often require precise maneuvering in very turbulent waters. Scouting from shore is often necessary, and conditions make rescue difficult. **Generally not possible for open canoes.** Boaters in covered canoes and kayaks should be able to Eskimo roll.

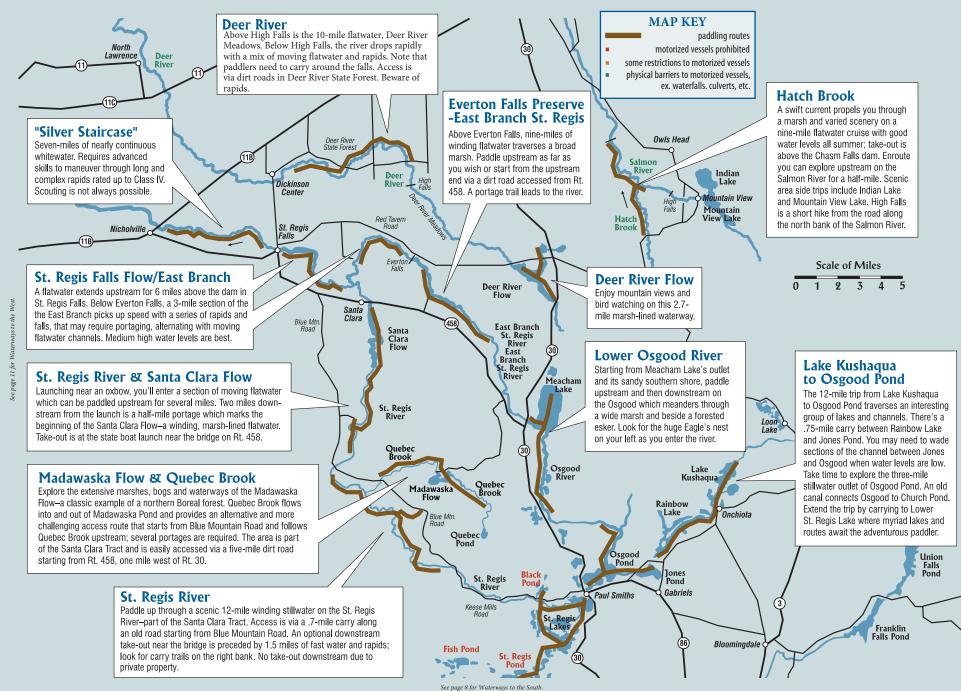
Class V. Extremely difficult, long, and very violent rapids with highly congested routes which nearly always must be scouted from shore. Rescue conditions are difficult and there is a significant hazard to life in event of a mishap. Ability to Eskimo roll is essential for kayaks and cances.

Class VI. Difficulties of Class V carried to the extreme of navigability. **Nearly impossible and very dangerous.** For teams of experts only, after close study and with all precautions taken.

Cold water temperatures below 50 degrees and extended trips in remote areas increase normal difficulty by one class level.



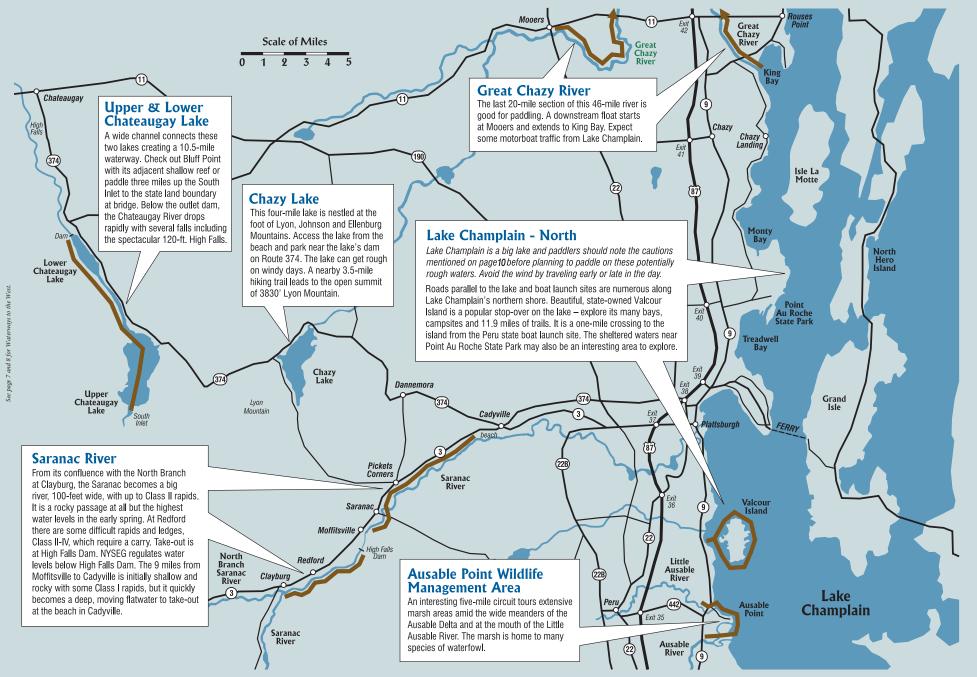
Deer River, Hatch Brook, Lake Kushaqua, Osgood Pond & River, Madawaska Flow & Quebec Brook, Rainbow Lake, St. Regis River

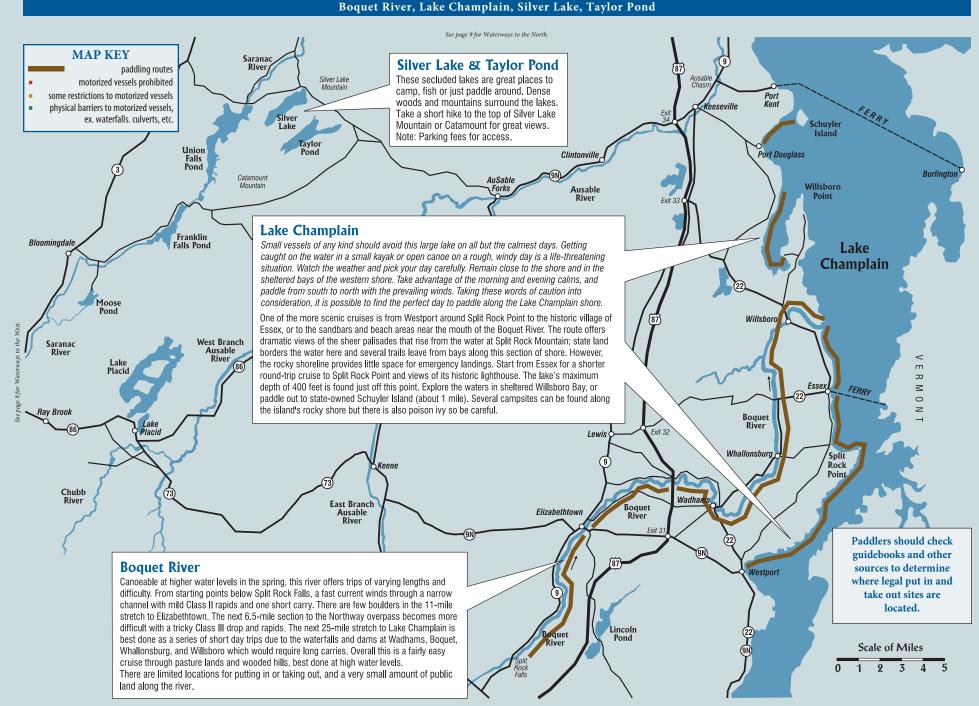


Ausable River, Chubb River, Saranac Lakes Chain, Saranac River, Saranac River Headwaters, St. Regis Canoe Area, St. Regis Lakes

See page 7 and 9 for Waterways to the North. Clavburg North Branch **Saranac River** St. Regis Canoe Area & the Saranac River Saranac River headwaters From Union Falls Pond, the Saranac River drops rapidly. Class I-II rapids The St. Regis Canoe Area and the headwater lakes and ponds of the Saranac Loon in the first 4 miles are followed by a Tefft Take River are a pond-hopper's paradise. Many carries are short and most routes Class V drop at Tefft Pond Falls. The Falls can be done as an unencumbered day trip. The classic "Seven Carries Route" carry is adjacent to private property. is 9 miles from Little Clear Pond to Paul Smiths, traversing 10 lakes and Saranac The next five miles include a complex ponds. You may need more time and a lightweight cance for the "Nine Carries River series of Class II-III ledges, drops and *Route*" which starts from either Hoel Pond or Long Pond (1.5 miles of carries) hydraulics which demand advanced or Little Clear Pond (2.5 miles of carries); your ultimate goal is the cluster of skills and ample water. It is rocky and ponds near remote Fish Pond. The area is bisected by a steep esker formation. there is a wide flunctuation in the Just south of the St. Regis Canoe Area, the Saranac River headwater pondswater level due to dam releases. Silver such as Follensby Clear. Floodwood and Fish Creek-provide the starting point St. Regis Lakes Loop Lake Rainbow for various short loop trips. Short carries connect the many small ponds and Lake The St. Regis Lakes-Lower St. Regis Taylor Pond channels. Expand these loops by carrying north into Long and Hoel Pond. Lake. Spitfire Lake and Upper St. Regis Osgood Pond Union Falls Pond Lake-are connected by wide channels: a loop tour would include a .6-mile AuSable Black St. Regis carry from the Upper Lake to the outlet Forks Pond River dam on the Lower Lake. Great Camps Paul Smiths can be seen along much of this route. Keese Mills Be sure to explore beautiful Black Pond. St. Regis ranklin Lake alls Pond (86) Bloominadale Wilmington **Fish Pond** Saranac River Permanent St. Regis The Saranac River is a slow-moving Little flatwater with one section of up to Lake Clear Moose Clear Class III water at Permanent Rapids Everest Pond Jav Hoel just before Franklin Falls Pond Carry Pond Lake Clear around the falls on the adjacent road. Saranac Lake Junction A .4-mile carry leads from the dam on ast Branch Colby Saranac Franklin Falls Pond to Union Falls Pond. Ausable River River Lake Upper Jay Lake Upper Placid Floodwo Lower Saranac Lake Saranac West Branch Ausable **East Branch** Fish River Rav Brook Creek **Ausable River** Middle Ponds Lake (30) Saranac Placid The East Branch has some Lake Scale of Miles Oseetah great spring paddling with Class Lake I water and a tricky Class III 4 5 0 2 3 Bartlei 1 boulder patch. You'll pass Carry quickly through a scenic valley Keene lined with high peaks and Indian West Branch Chubb meadows. Shoreline is mostly River Saranac Lakes Chain Ausable River private lands. Put in at boat Hulls aunch in Upper Jav. From the north end of Upper Saranac to the Cruise through eight miles of Stony Downstream take out is a east end of Lower Saranac is 17 5-miles of Creek mostly tranguil water with Tupper Lake 150 ft. stretch of state land, Ponde **Chubb River** continuous waterway with only one half-mile some Class I riffles and one 2 miles upstream (before) high carry. Leantos and campsites are found along Take a wilderness cruise upstream carry. Spring water levels are school. In summer, the water is 73 the shore and on islands. A fee is charged for best. Don't miss your take through a winding channel into a too shallow to paddle. Raquette River campsites on the Lower and Middle Saranac out just prior to Monument remote mountain-ringed marsh. The Keene 👌 Lakes. This popular route continues through nine-mile round trip has one short Falls. An unrunnable boulder Vallev Oseetah Lake into the Village of Saranac -filled gorge follows which carry midway and you may find Lake, where the Saranac River begins. is better viewed from Rt. 86. several beaver dams along the way.

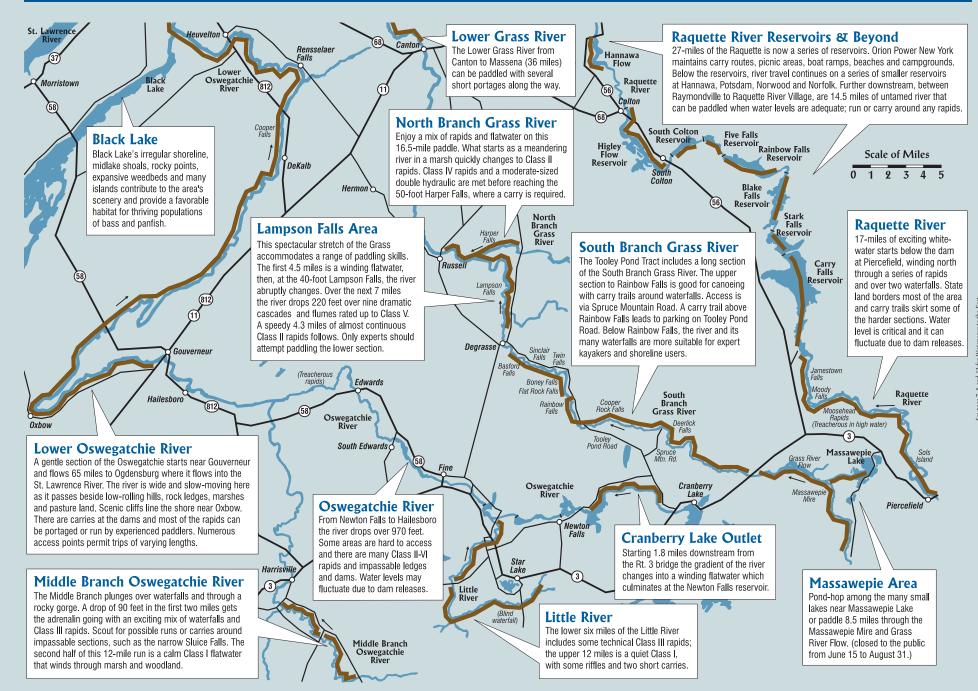
Ausable River, Chateaugay Lakes, Chazy Lake, Great Chazy River, Lake Champlain North, Saranac River





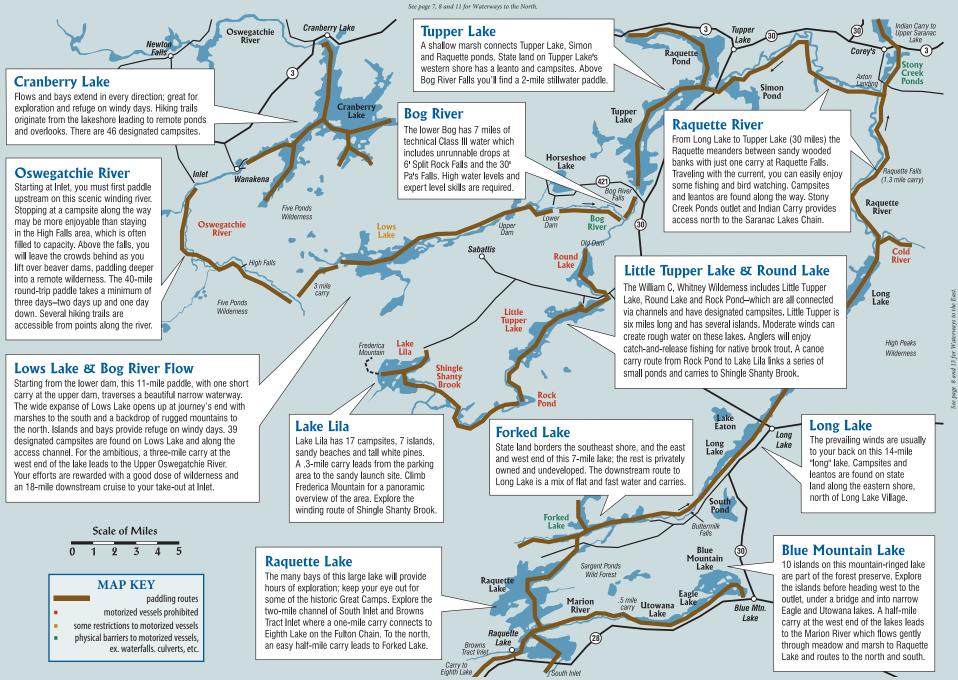
See page 13 for Waterways to the South





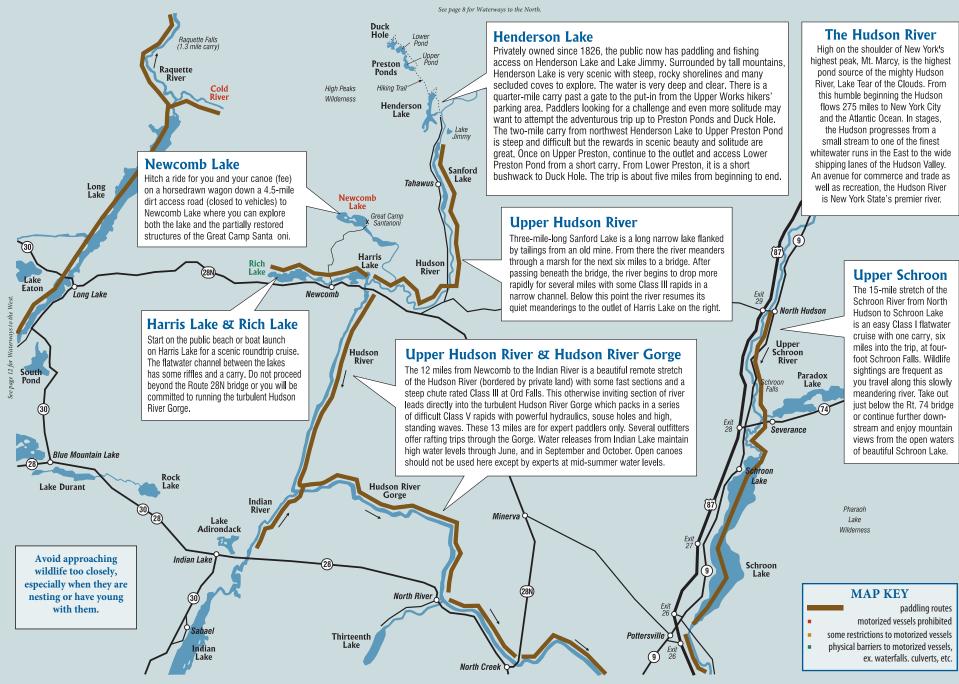
See page 12 and 14 for Waterways to the South.

Bog River, Blue Mtn. Lake, Cranberry Lake, Forked Lake, Lake Lila, Long Lake, Lows Lake, Oswegatchie River, Raquette Lake & River, Tupper Lake, Whitney Wilderness



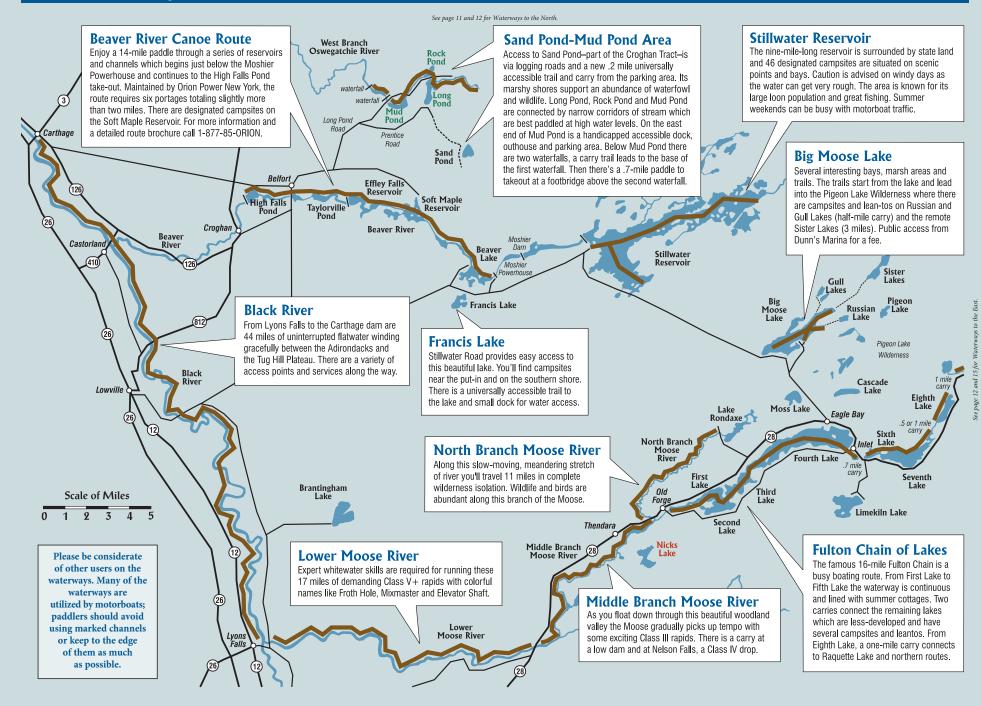
See page 14 and 15 for Waterways to the South

Harris Lake, Henderson Lake, Hudson River, Newcomb Lake, Rich Lake, Schroon River & Lake

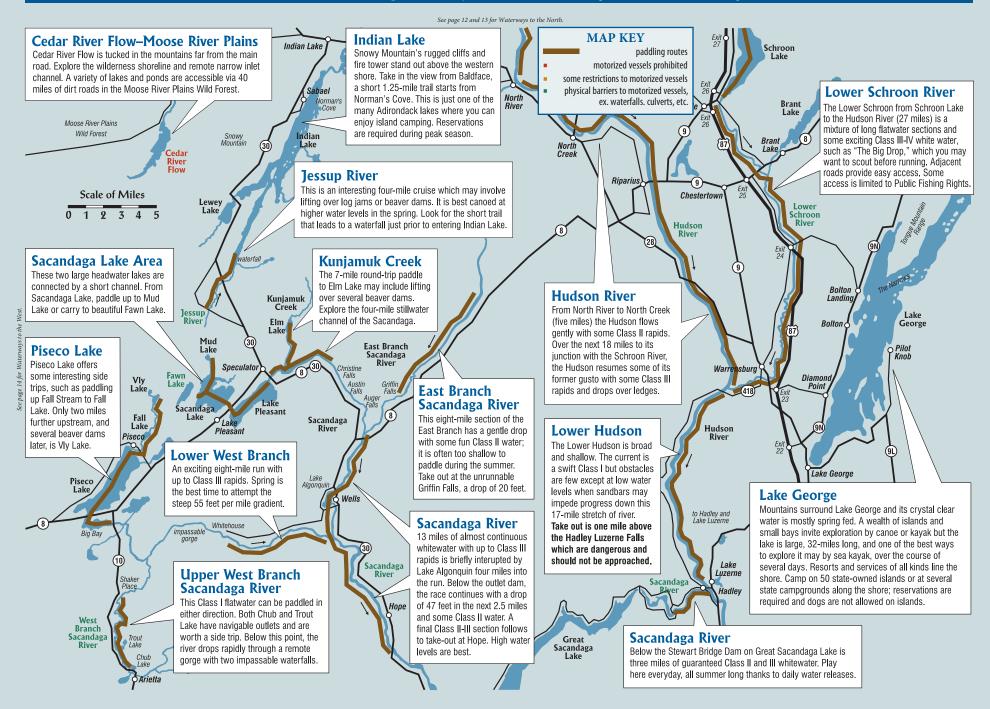


See page 15 for Waterways to the South

Beaver River, Big Moose Lake, Black River, Fulton Chain of Lakes, Francis Lake, Moose River, Moss Lake, Sand Pond-Mud Pond, Stillwater Reservoir



Cedar River, Hudson River, Indian Lake, Jessup River, Kunjamuk Creek, Lake George, Piseco Lake, Sacandaga River, Schroon River



Canoe/Kayak Camping in the Adirondacks Teresa Farrell

Camping is a tradition in many families and a beloved hobby for the thousands of people each year who flock to the woods for some restorative quality time with nature. This summer, why not try a selfsustained camping trip to one of the Adirondacks' beautiful on-water or island camping destinations? A more rustic take on the traditional tent camping experience and an altogether different way to get into nature than with an RV, island camping is one of the most rewarding ways to experience the outdoors. Don't be intimidated by the self-sufficient nature of a camping trip that doesn't include a vehicle. An excursion into nature in a canoe or kayak can deliver a truly rewarding and unique experience. If you want to truly feel the peace, calm, tranquility and beauty of nature there's no better way to do it than on a remote camping adventure.

The Adirondacks are teeming with opportunities for campers to shed excess baggage and leave hectic schedules on the shore as they set out for a few days or weeks of camping in some of the best-preserved natural areas in the country. Options range from state-operated island campgrounds to informal, primitive sites secluded in the most tranquil and remote spots in the Adirondack Park. Campers can choose their comfort level, keeping in mind that they'll have to plan for and bring all food, gear, and necessary supplies before starting out, and to remove all refuse when vacating the campsite. The trade-off for this feat of planning and packing is unparalleled—a true, unadulterated experience in exploring, enjoying, and becoming acquainted with the great



outdoors. This is the way the original Adirondack guides and early campers and naturalists did it, and though technology has upgraded the tools and supplies necessary for building a fire, cooking a meal, and staying out of the elements, the spirit of the Adirondacks remains untouched in these places. It whistles through the trees late at night or washes up in waves on a beachside site, and is the same spirit that has attracted campers for



over one hundred years. Here, the very soul of the Adirondacks is within reach. It circles in smoke around campfires and twinkles from amongst the breathtaking array of stars in the night sky. It wakes you with the haunting call of a loon and rises in the morning mist off the lake.

While it may seem that having such a rustic and self-reliant experience should be reserved for more seasoned campers, one of the most meaningful parts of the adventure is experiencing it for the first time—and it's not hard to get going. Proper gear is easy and relatively inexpensive. Outdoor shops, at home, and in the Adirondacks, have staff trained to outfit these types of trips, and many have rental equipment - including canoes and kayaks - that can be used for a fraction of the purchase price. With the addition of your own choice in amenities and some easily-stowed gear, you'll be on your way.

Many times, the most difficult part of the trip is choosing from the variety of places to go. In the Central Adirondacks, Alger Island, on Fourth Lake near Inlet, has 15 lean-to sites, and 2 tent sites with fireplaces as well as picnic areas, hibachis and pit privies. A hiking trail winds around the island and campers can explore their surroundings on Fourth Lake, or use Alger Island as a one-night stop on a multiday paddling excursion. As in all New York State campgrounds you must register and pay a nightly camping fee. The Fulton Chain of Lakes, which runs north from the island to reach Eighth Lake, can provide any

variety of on-water fun and days of opportunities to play and explore. If you forgot anything or need a quick fix of civilization the nearby village of Inlet can satisfy any on-land needs.

Continuing on from the Fulton Chain, wilderness camping experiences can also be found on Raquette Lake, Long Lake, and the

Raquette River, where island and shoreline campsites are found in abundance. Raquette Lake boasts lean-tos on nine sites scattered around the lake, some set back and requiring a carry. Long Lake and the Raquette River offer a variety of sites including many lean-tos.

A little farther north are two great destinations. Saranac Lake Islands Public Campground, on Lower and Middle Saranac Lakes is a New York State-owned campground with 87 campsites, including five lean-tos. From here campers can explore the Saranac lakes, Saranac River, and the surrounding shorelines that offer a number of hiking trails, including the popular Ampersand Mountain trail which starts from a beach on the south shore of Middle Saranac Lake.

The St. Regis Canoe Area, with access points located along State Route 30 just a few miles away from Saranac Lake, is the only designated canoe area in the state and the largest of its kind in the Northeast. The area is a veritable playground for canoeists and kayakers--with dozens of designated campsites and camping areas, including an occasional lean-to.

Encompassing over 19,000 the St. acres, Canoe Regis area consists of over 58 ponds small and lakes dotted with islands and ringed with miles of uninhabited shorelines.



Much more than just a camping or paddling destination, this area invites a peaceful experience of solitude in nature. A few ponds are accessible without a carry, for those who prefer to pick a place and stay there; but hiking trails and canoe carries dot the majority of the route, so it's a good idea to pack light and be ready to carry gear from one spot to the next. The portage trails here are short so carrying isn't as strenuous as it sounds. It's easy to enjoy vistas around each turn in the trail and to appreciate the area's pristine beauty with each step. This is the ideal spot to turn a beeping smartphone or email inbox into a distant memory. The St. Regis Canoe Area is a must-do for anyone who truly loves the outdoors.

As with any camping or hiking trip, make sure to bring up-todate topographical maps and the gear and information you need before setting out. With the exception of official DEC Public Campgrounds like Saranac Lake Islands and Alger Island, most sites don't take reservations but have a registration box at the area's launch. In most cases, camping is free, but a list of regulations is available at the New York State Department of Environmental Conservation's website, dec.ny.gov. More information, sources are listed on page 4 of this guide; at dec.ny.gov; and visitadirondacks.com. Wherever you choose to go - whatever type of trip suits you best - be sure to take advantage of this unparalleled opportunity to truly experience the best of camping in the Adirondacks.

Teresa Farrell is a freelance writer. She can be contacted via email, tfwriter@jmfpublishing.com

Notes:	Destinations:	Gear List:
	L	

LABATT BLUE LIGHT IS A PROUD SUPPORTER OF THE ADIRONDACKS



Always Refresh Responsibly. © 2012 Labatt USA, Buffalo, NY. All Rights Reserved

Enjoy the Power of the River — SAFELY

River systems are wonderful resources. The same rivers used to produce renewable hydropower also provide outstanding recreational opportunities for the public. We all need to share our rivers — safely. Every year in New York State, hundreds of people drown or are hospitalized for injuries that occur in the water* and 90% of people who drown are not wearing life jackets.

As the owner and operator of 75 hydropower facilities and 50 riverfront recreation areas in New York, Brookfield encourages you to have fun and be safe by wearing a U.S. Coast Guard-approved personal flotation device.

Whether you are fishing, boating or cross country skiing, Brookfield reminds you that dangers exist on water any time of the year, and that conditions can change quickly and without notice. Avoid areas such as dams, intake and water conveyance structures, gates, powerhouses and substations. Use only designated recreation areas, and respect all warning signs, buoys, sirens, booms, barriers and fences.

Always check water conditions before you recreate. One source is Waterline: www.h2oline.com or call 1-800-452-1742 (fishing edition) or 1-800-452-1737 (boating edition).

Brookfield

www.brookfieldrenewable.com

* New York State Department of Health Study

O 2012 Brookfield

Test Paddles Everyday

at Our Shop

518-524-2949

PLACID

BOATWORKS



get-a-way

ADIROND

EXIT 34 AND 35 OFF I-87 212 MI SOUTH OF PLATTSBURGH ON ROUTE 9 (518) 834-7454 - AUSABLECHASM.COM CGPS COORDINATES/44.525149-73.4627












"Go With The Pros"
Paddle-Fish-Camp-Hunt-Hike-Raft-Climb

Skilled
Professional
Dedicated to client
success and satisfaction
since 1891
For more info:
<u>www.nysoga.org</u>
or 866-4 NYSOGA




Adirondack Paddlefest May 17-19, 2013 • May 16-18, 2014 Old Forge, New York

America's Largest On-Water Canoe & Kayak Sale!





NEW YORK'S ADIRONDACKS VisitLakeGeorge.com



ADIRONDACK PADDLING AT ITS BEST!

Grab a paddle and begin your expedition... through the waters of the Lake George Area in New York's Adirondacks! Launch your kayak, canoe or SUP at one of many access sites throughout the area and explore the tranquility of scenic north country rivers, lakes and ponds. Seek out a whitewater outfitter or river guide for a trip of a lifetime down one of three Adirondack rivers offering exciting rapids to soothing lazy river tubing.

For additional details about recreational waterways and guides in the Lake George Area, including a FREE 'Whitewater, Tubing, and Canoe Access brochure', call 800-365-1050 x346, or request online at VisitLakeGeorge.com.

Explore more waterway content online at VisitLakeGeorge.com



Four great seasons ~one outstanding destination!

26

Paddle the Adirondack Lakes

Spectacular Canoe and Kayak Water

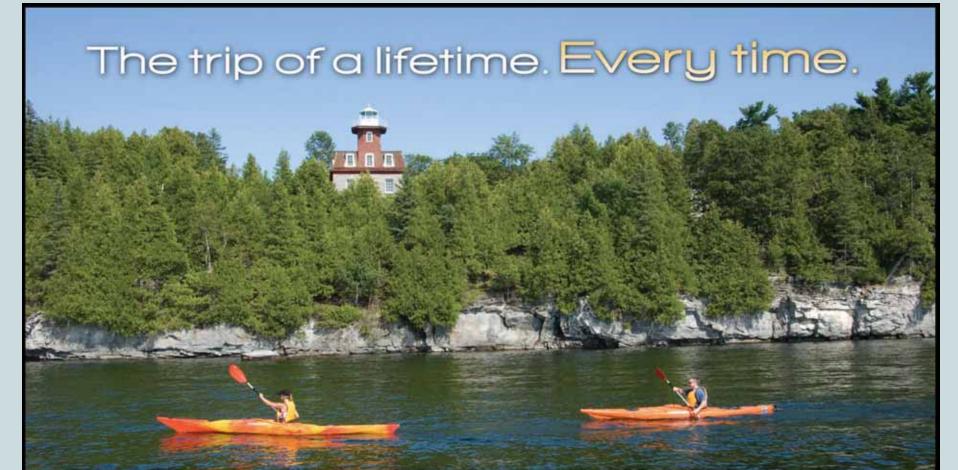
including 689 Lakes and Ponds • Saranac Lake Chain • St. Regis Wilderness Canoe Area • Raquette River to Tupper Lake

Get a free Adirondack Lake Country Canoe and Kayak Brochure ... with detailed canoe route information, map and other resources.

Call 800-709-4895 or visit adirondacklakes.com

Canoe Kayak

FRANKLIN COUNTY, NEW YORK



You'll need a lifetime to explore all the paddling opportunities awaiting you on the Adirondack Coast. Set-up base camp and discover:

Flatwater paddling on beautiful Lake Champlain -120-miles of historic sites, lighthouses and beaches Flatwater and whitewater paddling on the famed Ausable and Saranac Rivers Lake-to-lake trail systems and kayak camping routes high in the Adirondacks

- Different legs of the Northern Forest Canoe Trail including a 63-mile challenge for experienced paddlers
- The renowned Lake Champlain Birding Trail, quiet marshes and wildlife management areas Island trails accessible by water
- Stunning views of mountains, wilderness and wildlife
- Guided outings, overnight trips and shuttle service tours
- Equipment rentals and instruction for all skill levels



Visit goadirondack.com/paddle to plan your next adventure on New York's historic Adirondack Coast.

